

# PROJECTS OF THE VOLUNTEERS OF THE ENVIRONEMENT AGENCY OF ICELAND (UMHVERFISSTOFNUN) 2024





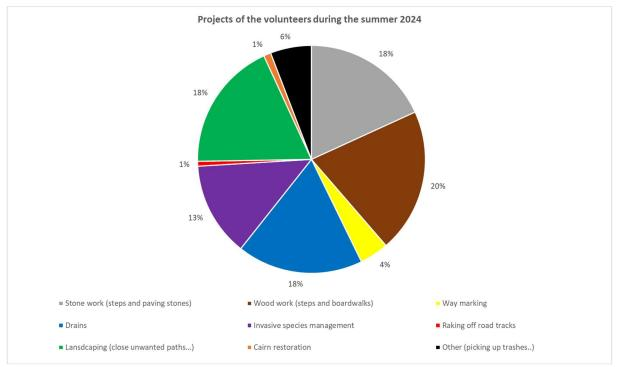


The volunteers of the environment agency worked in 22 protected areas during the summer 2024 all around Iceland, in the National Park of Snæfellsjökull (more specifically in Lóndrangar) and the Vatnajökull National Park (in Hljóðaklettar, Jökulsárgljúfur, Jökulsárlón, Skaftafell, Snæfell), in Mývatn, in the nature reserves of Dyrhólaey, Fjallabak, Geitland, Grótta, Gullfoss, Herdísarvík, Hólmanes and Vatnsfjörður, in the protected landscapes of Þjórsárdalur and Kerlingarfjöll, in the protected habitat of Andakíll, in the natural monuments of Búrfell, Geysir, Skógafoss, Stórurð and in many other areas registered on the nature conservation register of Iceland (Náttúruminjaskrá) such as Glymur, Heimaey, Hengifoss, Hjallanes, Múlagljúfur and Rauðisandur.

### The projects of the volunteers in nature protection and habitat restoration are diverse:

- Marking, maintaining and restoring natural trails by way marking, building steps and drains with stones or wood.
- Restoring landscapes and ecosystems (closing unwanted paths, raking off road tracks made by off road driving).
- Landscaping (restoring hiking trails in a way that they fit naturally in the landscape).
- Restoring vegetation for example where there were some unwanted paths
- Biodiversity: eradication of invasive species.
- Restoration of historical cairns (with the supervision of an expert from Minjastofnun, the Cultural Heritage Agency of Iceland).
- Cleaning natural and untouched areas (Hornstrandir, Reykjanes).
- Assisting the staff of the protected areas (from which lessons are learned) for example by assessing the conditions of natural hiking trails, counting guests in protected areas, assisting the ranger in fauna / flora inventories.
- Diverse educational work or nature interpretation
- Presentation and training (volunteers with a lot of experience share and thus pass on their knowledge to the new volunteers, e.g., in terms of team management).

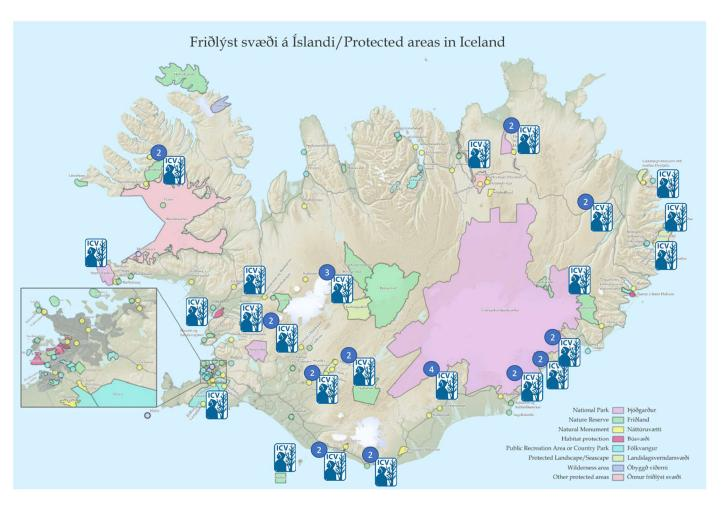
This report is describing the volunteers' work during the summer 2024. The chart below is presenting the type of work the volunteers has been doing.



Report of the volunteers' projects 2024

SITESw.ww.d.Preparation/coordination2,412Leaders' training00SNÆFELSJÖKULL ÞJÓÐG.5,427HERDÍSARVÍK2,412GRÓTTA1,26BÚRFELL OG BÚRFELLSGJÁ420SANDVATN / MÝVATN9,849VATNSFJÖRÐUR8,844GEITLAND5,427ANDAKÍLL525ÞJÓRSÁRDALUR1050KERLINGARFJÖLL15,276GEYSIR10,854FJALLABAK12,864SKÓGAFOSS10,854DYRHÓLAEY10,854STÓRURÐ5,427HÓLMANES5,427RAUÐISANDUR210GLYMUR5,427HEIMAEY5,427MÚLAGLJÚFUR10,854JÖKULSÁRLÓN10,854JÖKULSÁRLÓN10,854JÖKULSÁRLÓN10,854JÖKULSÁRLÓN10,854JÖKULSÁRLÓN10,854JÖKULSÁRLÓN10,854HJALLANES10,854JÖKULSÁRLÓN10,854JÖKULSÁRLÓN10,854JÖKULSÁRLÓN10,854JÖKULSÁRLÓN10,854JÖKULSÁRLÓN10,854JÖKULSÁRLÓN10,854JÖKULSÁRLÓN10,854JÖKULSÁRLÓN10,854JÖKULSÁRLÓN5,427 <th colspan="2">Location of the work done by the volunteers during summer 2024</th>	Location of the work done by the volunteers during summer 2024		
Leaders' training         0         0           SNÆFELSJÖKULL ÞJÓÐG.         5,4         27           HERDÍSARVÍK         2,4         12           GRÓTTA         1,2         6           BÚRFELL OG BÚRFELLSGJÁ         4         20           SANDVATN / MÝVATN         9,8         49           VATNSFJÖRÐUR         8,8         44           GEITLAND         5,4         27           ANDAKÍLL         5         25           ÞJÓRSÁRDALUR         10         50           KERLINGARFJÖLL         15,2         76           GEYSIR         10,8         54           FJALLABAK         12,8         64           SKÓGAFOSS         10,8         54           DYRHÓLAEY         10,8         54           STÓRURÐ         5,4         27           HÓLMANES         5,4         27           RAUÐISANDUR         2         10           GLYMUR         5,4         27           HEIMAEY         5,4         27           MÚLAGLJÚFUR         10,8         54           JÖKULSÁRLÓN         10,8         54           JÖKULSÁRLÓN         10,8         54	SITES	w.w	w.d.
SNÆFELSJÖKULL ÞJÓÐG.         5,4         27           HERDÍSARVÍK         2,4         12           GRÓTTA         1,2         6           BÚRFELL OG BÚRFELLSGJÁ         4         20           SANDVATN / MÝVATN         9,8         49           VATNSFJÖRÐUR         8,8         44           GEITLAND         5,4         27           ANDAKÍLL         5         25           ÞJÓRSÁRDALUR         10         50           KERLINGARFJÖLL         15,2         76           GEYSIR         10,8         54           FJALLABAK         12,8         64           SKÓGAFOSS         10,8         54           DYRHÓLAEY         10,8         54           STÓRURÐ         5,4         27           HÓLMANES         5,4         27           RAUÐISANDUR         2         10           GLYMUR         5,4         27           HÉIMAEY         5,4         27           MÚLAGLJÚFUR         10,8         54           JÖKULSÁRLÓN         10,8         54           JÖKULSÁRLÓN         10,8         54           JÖKULSÁRLÓN         10,8         54	Preparation/coordination	2,4	12
HERDÍSARVÍK         2,4         12           GRÓTTA         1,2         6           BÚRFELL OG BÚRFELLSGJÁ         4         20           SANDVATN / MÝVATN         9,8         49           VATNSFJÖRÐUR         8,8         44           GEITLAND         5,4         27           ANDAKÍLL         5         25           ÞJÓRSÁRDALUR         10         50           KERLINGARFJÖLL         15,2         76           GEYSIR         10,8         54           FJALLABAK         12,8         64           SKÓGAFOSS         10,8         54           DYRHÓLAEY         10,8         54           STÓRURÐ         5,4         27           HÓLMANES         5,4         27           RAUÐISANDUR         2         10           GLYMUR         5,4         27           HEIMAEY         5,4         27           MÚLAGLJÚFUR         10,8         54           SKAFTAFELL         29         145           JÖKULSÁRLÓN         10,8         54           JIÓKULSÁRLÓN         10,8         54           DETTIFOSS         5,4         27	Leaders' training	0	0
GRÓTTA         1,2         6           BÚRFELL OG BÚRFELLSGJÁ         4         20           SANDVATN / MÝVATN         9,8         49           VATNSFJÖRÐUR         8,8         44           GEITLAND         5,4         27           ANDAKÍLL         5         25           ÞJÓRSÁRDALUR         10         50           KERLINGARFJÖLL         15,2         76           GEYSIR         10,8         54           FJALLABAK         12,8         64           SKÓGAFOSS         10,8         54           DYRHÓLAEY         10,8         54           STÓRURÐ         5,4         27           HÓLMANES         5,4         27           RAUÐISANDUR         2         10           GLYMUR         5,4         27           HEIMAEY         5,4         27           MÚLAGLJÚFUR         10,8         54           JÖKULSÁRLÓN         10,8         54	SNÆFELSJÖKULL ÞJÓÐG.	5,4	27
BÚRFELL OG BÚRFELLSGJÁ         4         20           SANDVATN / MÝVATN         9,8         49           VATNSFJÖRÐUR         8,8         44           GEITLAND         5,4         27           ANDAKÍLL         5         25           ÞJÓRSÁRDALUR         10         50           KERLINGARFJÖLL         15,2         76           GEYSIR         10,8         54           FJALLABAK         12,8         64           SKÓGAFOSS         10,8         54           DYRHÓLAEY         10,8         54           STÓRURÐ         5,4         27           HÓLMANES         5,4         27           RAUÐISANDUR         2         10           GLYMUR         5,4         27           HEIMAEY         5,4         27           MÚLAGLJÚFUR         10,8         54           SKAFTAFELL         29         145           JÖKULSÁRLÓN         10,8         54           DETTIFOSS         5,4         27           HJALLANES         10,8         54           DETTIFOSS         5,4         27           HJÓÐAKLETTAR         4,4         22	HERDÍSARVÍK	2,4	12
SANDVATN / MÝVATN         9,8         49           VATNSFJÖRÐUR         8,8         44           GEITLAND         5,4         27           ANDAKÍLL         5         25           ÞJÓRSÁRDALUR         10         50           KERLINGARFJÖLL         15,2         76           GEYSIR         10,8         54           FJALLABAK         12,8         64           SKÓGAFOSS         10,8         54           DYRHÓLAEY         10,8         54           STÓRURÐ         5,4         27           HÓLMANES         5,4         27           RAUÐISANDUR         2         10           GLYMUR         5,4         27           HEIMAEY         5,4         27           MÚLAGLJÚFUR         10,8         54           SKAFTAFELL         29         145           JÖKULSÁRLÓN         10,8         54           JÖKULSÁRLÓN         10,8         54           DETTIFOSS         5,4         27           HJALLANES         10,8         54           DETTIFOSS         5,4         27           HJÓÐAKLETTAR         4,4         22	GRÓTTA	1,2	6
VATNSFJÖRÐUR         8,8         44           GEITLAND         5,4         27           ANDAKÍLL         5         25           ÞJÓRSÁRDALUR         10         50           KERLINGARFJÖLL         15,2         76           GEYSIR         10,8         54           FJALLABAK         12,8         64           SKÓGAFOSS         10,8         54           DYRHÓLAEY         10,8         54           STÓRURÐ         5,4         27           HÓLMANES         5,4         27           RAUÐISANDUR         2         10           GLYMUR         5,4         27           HEIMAEY         5,4         27           MÚLAGLJÚFUR         10,8         54           JÖKULSÁRLÓN         10,8         54           JÖKULSÁRLÓN         10,8         54           JÖKULSÁRLÓN         10,8         54           JÖKULSÁRLÓN         10,8         54           DETTIFOSS         5,4         27           HJALLANES         10,8         54           DETTIFOSS         5,4         27           HJÓÐAKLETTAR         4,4         22           SNÆ	BÚRFELL OG BÚRFELLSGJÁ	4	20
GEITLAND         5,4         27           ANDAKÍLL         5         25           ÞJÓRSÁRDALUR         10         50           KERLINGARFJÖLL         15,2         76           GEYSIR         10,8         54           FJALLABAK         12,8         64           SKÓGAFOSS         10,8         54           DYRHÓLAEY         10,8         54           STÓRURÐ         5,4         27           HÓLMANES         5,4         27           RAUÐISANDUR         2         10           GLYMUR         5,4         27           HEIMAEY         5,4         27           MÚLAGLJÚFUR         10,8         54           JÖKULSÁRLÓN         10,8         54           DETTIFOSS         5,4         27           HJALLANES         10,8         54           DETTIFOSS         5,4         27           Working weeks/days         226,2         1131,0	SANDVATN / MÝVATN	9,8	49
ANDAKÍLL         5         25           ÞJÓRSÁRDALUR         10         50           KERLINGARFJÖLL         15,2         76           GEYSIR         10,8         54           FJALLABAK         12,8         64           SKÓGAFOSS         10,8         54           DYRHÓLAEY         10,8         54           STÓRURÐ         5,4         27           HÓLMANES         5,4         27           RAUÐISANDUR         2         10           GLYMUR         5,4         27           HEIMAEY         5,4         27           MÚLAGLJÚFUR         10,8         54           JÖKULSÁRLÓN         10,8         54           DETTIFOSS         5,4         27           HLIÓÐAKLETTAR         4,4         22           SNÆFELL         5,4         27           Working weeks/days         226,2         1131,0 <th>VATNSFJÖRÐUR</th> <th>8,8</th> <th>44</th>	VATNSFJÖRÐUR	8,8	44
ÞJÓRSÁRDALUR         10         50           KERLINGARFJÖLL         15,2         76           GEYSIR         10,8         54           FJALLABAK         12,8         64           SKÓGAFOSS         10,8         54           DYRHÓLAEY         10,8         54           STÓRURÐ         5,4         27           HÓLMANES         5,4         27           RAUÐISANDUR         2         10           GLYMUR         5,4         27           HENGIFOSS         10,8         54           HEIMAEY         5,4         27           MÚLAGLJÚFUR         10,8         54           JÖKULSÁRLÓN         10,8         54           HJALLANES         10,8         54           JÖKULSÁRLÓN         10,8         54           HJÁLANES         10,8         54           JÖKULSÁRLÓN         10,8         54           DETTIFOSS         5,4         27           HLJÓÐAKLETTAR         4,4         22           SNÆFELL         5,4         27           Working weeks/days         226,2         1131,0	GEITLAND	5,4	27
KERLINGARFJÖLL         15,2         76           GEYSIR         10,8         54           FJALLABAK         12,8         64           SKÓGAFOSS         10,8         54           DYRHÓLAEY         10,8         54           STÓRURÐ         5,4         27           HÓLMANES         5,4         27           RAUÐISANDUR         2         10           GLYMUR         5,4         27           HEINGIFOSS         10,8         54           SKAFTAFELL         29         145           JÖKULSÁRLÓN         10,8         54           DETTIFOSS         5,4         27           HLJÓÐAKLETTAR         4,4         22           SNÆFELL         5,4         27           Working weeks/days         226,2         1131,0	ANDAKÍLL	5	25
GEYSIR         10,8         54           FJALLABAK         12,8         64           SKÓGAFOSS         10,8         54           DYRHÓLAEY         10,8         54           STÓRURÐ         5,4         27           HÓLMANES         5,4         27           RAUÐISANDUR         2         10           GLYMUR         5,4         27           HEIMAEY         5,4         27           MÚLAGLJÚFUR         10,8         54           SKAFTAFELL         29         145           JÖKULSÁRLÓN         10,8         54           HJALLANES         10,8         54           DETTIFOSS         5,4         27           HJÓÐAKLETTAR         4,4         22           SNÆFELL         5,4         27           Working weeks/days         226,2         1131,0	ÞJÓRSÁRDALUR	10	50
FJALLABAK         12,8         64           SKÓGAFOSS         10,8         54           DYRHÓLAEY         10,8         54           STÓRURÐ         5,4         27           HÓLMANES         5,4         27           RAUÐISANDUR         2         10           GLYMUR         5,4         27           HEIMAEY         5,4         27           MÚLAGLJÚFUR         10,8         54           SKAFTAFELL         29         145           JÖKULSÁRLÓN         10,8         54           HJALLANES         10,8         54           DETTIFOSS         5,4         27           HJÓÐAKLETTAR         4,4         22           SNÆFELL         5,4         27           Working weeks/days         226,2         1131,0	KERLINGARFJÖLL	15,2	76
SKÓGAFOSS         10,8         54           DYRHÓLAEY         10,8         54           STÓRURÐ         5,4         27           HÓLMANES         5,4         27           RAUÐISANDUR         2         10           GLYMUR         5,4         27           HENGIFOSS         10,8         54           HEIMAEY         5,4         27           MÚLAGLJÚFUR         10,8         54           JÖKULSÁRLÓN         10,8         54           HJALLANES         10,8         54           DETTIFOSS         5,4         27           HJÓÐAKLETTAR         4,4         22           SNÆFELL         5,4         27           Working weeks/days         226,2         1131,0	GEYSIR	10,8	54
DYRHÓLAEY         10,8         54           STÓRURÐ         5,4         27           HÓLMANES         5,4         27           RAUÐISANDUR         2         10           GLYMUR         5,4         27           HENGIFOSS         10,8         54           HEIMAEY         5,4         27           MÚLAGLJÚFUR         10,8         54           JÖKULSÁRLÓN         10,8         54           JÖKULSÁRLÓN         10,8         54           DETTIFOSS         5,4         27           HLJÓÐAKLETTAR         4,4         22           SNÆFELL         5,4         27           Working weeks/days         226,2         1131,0	FJALLABAK	12,8	64
STÓRURÐ         5,4         27           HÓLMANES         5,4         27           RAUÐISANDUR         2         10           GLYMUR         5,4         27           HENGIFOSS         10,8         54           HEIMAEY         5,4         27           MÚLAGLJÚFUR         10,8         54           SKAFTAFELL         29         145           JÖKULSÁRLÓN         10,8         54           DETTIFOSS         5,4         27           HLJÓÐAKLETTAR         4,4         22           SNÆFELL         5,4         27           Working weeks/days         226,2         1131,0           UST SITES         123,6         618	SKÓGAFOSS	10,8	54
HÓLMANES         5,4         27           RAUÐISANDUR         2         10           GLYMUR         5,4         27           HENGIFOSS         10,8         54           HEIMAEY         5,4         27           MÚLAGLJÚFUR         10,8         54           SKAFTAFELL         29         145           JÖKULSÁRLÓN         10,8         54           DETTIFOSS         5,4         27           HLJÓÐAKLETTAR         4,4         22           SNÆFELL         5,4         27           Working weeks/days         226,2         1131,0	DYRHÓLAEY	10,8	54
RAUÐISANDUR         2         10           GLYMUR         5,4         27           HENGIFOSS         10,8         54           HEIMAEY         5,4         27           MÚLAGLJÚFUR         10,8         54           SKAFTAFELL         29         145           JÖKULSÁRLÓN         10,8         54           HJALLANES         10,8         54           DETTIFOSS         5,4         27           HLJÓÐAKLETTAR         4,4         22           SNÆFELL         5,4         27           Working weeks/days         226,2         1131,0	STÓRURÐ	5,4	27
GLYMUR         5,4         27           HENGIFOSS         10,8         54           HEIMAEY         5,4         27           MÚLAGLJÚFUR         10,8         54           SKAFTAFELL         29         145           JÖKULSÁRLÓN         10,8         54           HJALLANES         10,8         54           DETTIFOSS         5,4         27           HLJÓÐAKLETTAR         4,4         22           SNÆFELL         5,4         27           Working weeks/days         226,2         1131,0           UST SITES         123,6         618	HÓLMANES	5,4	27
HENGIFOSS         10,8         54           HEIMAEY         5,4         27           MÚLAGLIÚFUR         10,8         54           SKAFTAFELL         29         145           JÖKULSÁRLÓN         10,8         54           HJALLANES         10,8         54           DETTIFOSS         5,4         27           HLJÓÐAKLETTAR         4,4         22           SNÆFELL         5,4         27           Working weeks/days         226,2         1131,0           UST SITES         123,6         618	RAUÐISANDUR	2	10
HEIMAEY         5,4         27           MÚLAGLJÚFUR         10,8         54           SKAFTAFELL         29         145           JÖKULSÁRLÓN         10,8         54           HJALLANES         10,8         54           DETTIFOSS         5,4         27           HLJÓÐAKLETTAR         4,4         22           SNÆFELL         5,4         27           Working weeks/days         226,2         1131,0           UST SITES         123,6         618	GLYMUR	5,4	27
MÚLAGLJÚFUR         10,8         54           SKAFTAFELL         29         145           JÖKULSÁRLÓN         10,8         54           HJALLANES         10,8         54           DETTIFOSS         5,4         27           HLJÓÐAKLETTAR         4,4         22           SNÆFELL         5,4         27           Working weeks/days         226,2         1131,0           UST SITES         123,6         618	HENGIFOSS	10,8	54
SKAFTAFELL         29         145           JÖKULSÁRLÓN         10,8         54           HJALLANES         10,8         54           DETTIFOSS         5,4         27           HLJÓÐAKLETTAR         4,4         22           SNÆFELL         5,4         27           Working weeks/days         226,2         1131,0           UST SITES         123,6         618	HEIMAEY	5,4	27
JÖKULSÁRLÓN         10,8         54           HJALLANES         10,8         54           DETTIFOSS         5,4         27           HLJÓÐAKLETTAR         4,4         22           SNÆFELL         5,4         27           Working weeks/days         226,2         1131,0           UST SITES         123,6         618	MÚLAGLJÚFUR	10,8	54
HJALLANES         10,8         54           DETTIFOSS         5,4         27           HLJÓÐAKLETTAR         4,4         22           SNÆFELL         5,4         27           Working weeks/days         226,2         1131,0           UST SITES         123,6         618	SKAFTAFELL	29	145
DETTIFOSS         5,4         27           HLJÓÐAKLETTAR         4,4         22           SNÆFELL         5,4         27           Working weeks/days         226,2         1131,0           UST SITES         123,6         618	JÖKULSÁRLÓN	10,8	54
HLJÓÐAKLETTAR         4,4         22           SNÆFELL         5,4         27           Working weeks/days         226,2         1131,0           UST SITES         123,6         618	HJALLANES	10,8	54
SN/EFELL         5,4         27           Working weeks/days         226,2         1131,0           UST SITES         123,6         618	DETTIFOSS	5,4	27
Working weeks/days         226,2         1131,0           UST SITES         123,6         618	HLJÓÐAKLETTAR	4,4	22
UST SITES 123,6 618	SNÆFELL	5,4	27
	Working weeks/days	226,2	1131,0
<b>OTHER SITES</b> 100,2 501	UST SITES	123,6	618
	OTHER SITES	100,2	501

# LOCATIONS OF THE VOLUNTEERS' PROJECTS 2024



and there are a second and the second are a second at the second	Snæfellsjökull National Park
	Number of volunteers' teams: 1 Working days: 27 Team leader(s): Rebecca Campbell Director of the National Park / Expert (or Ranger): Hákon 30.06 – 06.07
Assessment/problem	<b>Malarrif - Lóndrangar:</b> Work was done on the hiking from Malarrif to Svalþúfa. The problem often get off the path.
Project	Steps made out of stone were repaired and added to the existing path between Sva





on Ásgeirsson

<text>

# Andakíll, protected habitat

Number of volunteers' teams: 1 Working days: 25 Team leader(s): Rebecca Campbell Director of the National Park / Expert (or Ranger): Þórhildur María Kristinsdóttir

16.06 - 22.06

There is a lot of invasive species in the area that is spreading (lupine...).

• Lupine and cow parsley were trimmed and removed with roots, in collaboration with the Agriculture University of Iceland



Assessment/problem

	Geitland, natural monument Number of volunteers' teams: 1 Working days: 27 Team leader(s): Danny Lake Director of the National Park / Expert (or Ranger): Þórhildur María Kris 30.06 – 06.07
Assessment/problem	A lot of lupines is spreading and needs to be cut.
Project	<ul><li>Lupine was cut in Geitland.</li><li>Drains and channels were built along the hiking trail in Hraunfossar.</li></ul>



# ristinsdóttir

	Rauðisandur and Vatnsfjörður, nature rese Number of volunteers' teams: 2 Working days: 54 Team leader(s): Daniel Averill & Rebecca Campbell Director of the National Park / Expert (or Ranger): Edda Kristín Eiríks 23.06 – 29.06 28.07 – 03.08
Assessment/problem	Rauðisandur: Lupine is spreading in the area.         Vatnsdalur: the hiking trail needs improvement by waymarking, moving vegetation to close wild trails, m simple footbridges.
Project	<ul> <li>Lupine was cut down and removed with roots in Rauðisandur.</li> <li>Off-trails were closed off with landscaping.</li> <li>Small bridges were built and put in place to cross the river.</li> </ul>

# serve

íksdóttir

mowing, building steps and installing two



	Mývatn and Laxá, nature reserve         Number of volunteers' teams: 2         Working days: 49         Team leader(s):         Rebecca Campbell & Grace Taylor         Director of the National Park / Expert (or Ranger):         Dagbjört Jónso         23.06 – 29.06         14.07 – 20.07
Assessment/problem Project	<ul> <li>Lupine and cow parsiey are spreading in the protected areas of MyVath, the river Laxa and Sandvath.</li> <li>Lupine was trimmed on the north bank of Sandvath and in Geiteyjarströnd in Mývath.</li> <li>The hiking trail was repaired in Dimmuborgir and Vindbelgjarfjall.</li> <li>Some vegetation was transplanted in Kálfaströnd.</li> <li>Lupine was cut by Goðafoss.</li> </ul>
	<image/>

# sdóttir

And a second sec	Hólmanes, nature reserve Number of volunteers' teams: 1 Working days: 27 Team leader(s): Aline Boer Director of the National Park / Expert (or Ranger): Lára Björnsdót 07.07 – 13.07
Assessment/problem	Invasive species (especially lupines) are spreading in the area, it is important to eradicate the patches that are and that have developed in recent years.
Project	<ul> <li>Lupine was removed with the roots in the nature reserve.</li> <li>Some lupine and other invasive species plants were cut down or trimmed.</li> </ul>



### lóttir

# are present in the Hólmanes nature reserve

A CONTRACTOR	Stórurð, natural monument
TERMENTO ALTRENE DE LA CONTRACTA DE LA CONTRAC	Number of volunteers' teams: 1 Working days: 27 Team leader(s): Lyn Evans Director of the National Park / Expert (or Ranger): Lára Björnsdó 14.07 – 20.07
Assessment/problem	A lot of trash has accumulated on the shore.
Project	<ul> <li>Beach cleaning in Stapavík.</li> <li>Wooden bridges were built and installed.</li> <li>Small bridges and drains were built and installed on the hiking trails in Stórurð.</li> </ul>



## dóttir

	Skógafoss, natural monument
	Number of volunteers' teams: 2 Working days: 54 Team leader(s): Daniel Smith & Lea Matscheroth Director of the National Park / Expert (or Ranger): Ragnheiður Björk Sigu
entropy of the second s	04.08 – 10.08 11.08 – 17.08
Assessment/problem	<b>Skógaheiði:</b> Work needs to be continued on the hiking path by closing off unwanted paths and repairing t around the new path on Skogaheiði are needed.
Project	<ul> <li>A new fence was installed along the path to avoid the visitors to go off the path.</li> <li>Seeds were sowed in the most damaged areas.</li> <li>Some vegetation was used from donor sites to repair the most damaged areas.</li> </ul>



## igurðardóttir

g the path itself. Drainage and landscaping

	Dyrhólaey, nature reserve Number of volunteers' teams: 2 Working days: 54 Team leader(s): Rebecca Campbell & Grace Taylor Director of the National Park / Expert (or Ranger): Ragnheiður Björk Sigurd 21.07 – 27.07 11.08 – 17.08
Assessment/problem	The hiking trail needs to be widened to improve the safety of the visitors.
Project	<ul> <li>Some stone steps were built by the existing steps to widen the path. The 2 teams that worked on the safer path from Láey to Háey.</li> </ul>
	<image/>

## gurðardóttir

the trail succeeded in making a wider and



Accesses to Alice to be let to the set of th	Geysir, natural monument         Number of volunteers' teams: 1         Working days: 54         Team leader(s): Jacob Williams & Danny Lake         Director of the National Park / Expert (or Ranger): Valdimar Kristjår         16.06 – 22.06         23.06 – 29.06         Repairs need to be made on the path in Laugarfell, especially new drains.
Assessment/problem	Drains were built on the path to Gullfoss in several places.
Project	<ul> <li>Lupine was trimmed.</li> </ul>

### ánsson

<image/>	Þjórsárdalur, protected landscape         Number of volunteers' teams: 2         Working days: 50         Team leader(s): David Millar & Callum Nicol         Director of the National Park / Expert (or Ranger): Daníel Freyr Jór         21.07 – 27.07         04.08 – 10.08
	<text></text>
	<image/>

### ónsson



	Fjallabak, Nature reserve Number of volunteers' teams: 2 Working days: 64 Team leader(s): Rebecca Campbell & Callum Nicol. Director of the National Park / Expert (or Ranger): Daníel Freyr Jóns 18.08 – 24.08
Assessment/problem	Maintenance of footpaths and other infrastructure needed in Landmannahellir, Rauðufossar, Stútur, Laugah painting of posts on Laugavegur.
Project	<ul> <li>Work was carried out on repairs and restoration of an old footpath on the slopes of Suðurnám. Due day, but the results of that day's work were excellent. The first step was taken to close a long and la</li> <li>The erosion was filled with rocks and soil, a drain was made to drain water away from the path.</li> <li>A ford over a hot stream was repaired at the beginning of the footpath up to Laugahraun.</li> </ul>
	<image/>

Report of the volunteers' projects 2024

### nsson

ahraun, etc. there is also a need for

Due to the weather, work was done for one large erosion in the mountainside.



	Kerlingarfjöll, protected landscape         Number of volunteers' teams: 3         Working days: 76         Team leader(s): Nicky Kraft, Kelly Powell & Callum Nicol         Director of the National Park / Expert (or Ranger): Valdimar Kristjáns         14.07 – 20.07         11.08 – 17.08
Assessment/problem	Steps need to be repaired in Hveradalir.
Project	Wooden steps in Kerlingarfjöll that needed maintenance were repaired - wooden boxes were built.
	<image/>

### ánsson



	Búrfell and Búrfellsgjá, natural monume Number of volunteers' teams: 1 Working days: 20 Team leader(s): Rebecca Campbell Director of the National Park / Expert (or Ranger): René Biasone, Julie Kermarec, 07.07 – 13.07
Assessment/problem	Archaeological sites are being damaged up in the crater due to the traffic. Stray paths scattered around the new path.
Project	<ul> <li>Lupine was removed with the roots.</li> <li>Self-seeded pine trees were removed with the roots.</li> <li>Poles and ropes were installed to close unwanted paths.</li> </ul>
	<image/>

# ent

# c, Ásta Davíðsdóttir

# the area. Waymarking must be added on a







A STATUS CONTRACT OF CONTRACT	Jökulsárlón, Vatnajökull National Pa Number of volunteers' teams: 2 Working days: 54 Team leader(s): Aline Boer & Lyn Evans Director of the National Park / Expert (or Ranger): Steinunn Hödd Harðardóttir, Ann 23.06 – 29.06 21.07 – 27.07
Assessment/problem	Huge number of visitors every day. Great need for reinforcements to be able to carry out important nature control traffic.
Project	<ul> <li>The hiking trails were way marked.</li> <li>The unwanted paths were closed.</li> <li>A fence was placed along the trail.</li> <li>Many poles were taken down in accordance to the head ranger's intructions.</li> </ul>







# nna Ragnarsdóttir Pedersen

re conservation projects to prevent damage and



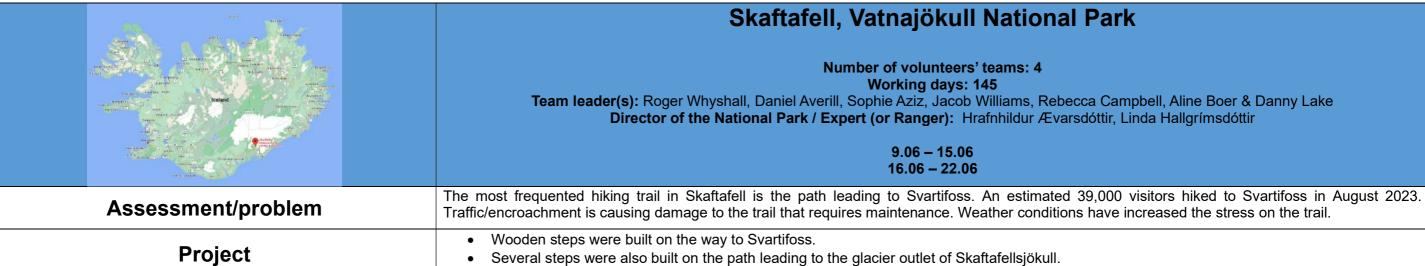


Image: Section of the section of t	Hjallanes, Vatnajökull National Par Number of volunteers' teams: 2 Working days: 54 Team leader(s): Rhiannon Green & Daniel Smith Director of the National Park / Expert (or Ranger): Steinunn Hödd Harðardóttir, Ann 28.07 – 03.08 04.08 – 10.08
Assessment/problem	There is a high pressure on the land and a risk of damage to nature and vegetation.
Project	Boardwalks were built and installed.
	<image/>

# rk

# nna Ragnarsdóttir Pedersen









and the second	Snæfell, Vatnajökull National Park
A SEC VICENCE VICEN	Number of volunteers' teams: 2 Working days: 27 Team leader(s): Lea Matscheroth Director of the National Park / Expert (or Ranger): Ragna Fanney Jóhannsdóttir, S 28.07 – 03.08
	Vegetation erosion near a trail that has been repaired, but erosion and damage still exist along the trail. C need to be marked.
Project	<ul> <li>A wet area was repaired on the ascent of Snæfell.</li> <li>A hiking trail was marked from Þjófagilsá to Sótavistur.</li> <li>Off-road driving in Vatnsdalur and several jeep trails in the area were repaired, for example the trail</li> </ul>





# , Stefán Frímann Jökulsson

# l. Old off-road driving and worn-out trails. Trails

# rail towards Vestari-Sauðahnjúk.

# Dettifoss, Vatnajökull National Park

Number of volunteers' teams: 2 Working days: 27 Team leader(s): Nicky Kraft Director of the National Park / Expert (or Ranger): Guðrún Jónsdóttir, Sif Jóhannesar Ástudóttir

07.07 - 13.07

Assessment/problem

The Fosshvammur ring road has become impassable due to flooding and mudslides. Part of the path needs to be changed by adding steps. It is also necessary to find ways to drain the area better.

Project

• Several drains were built on the path.





	Hljóðaklettar, Vatnajökull National Pa Number of volunteers' teams: 2 Working days: 22 Team leader(s): David Millar Director of the National Park / Expert (or Ranger): Guðrún Jónsdóttir, Sif Jóh 30.06 – 06.07
Assessment/problem	Part of the path gets submerged in water if it rains a lot and then this hiking trail has to be closed. For the raises this part of the path and then lay a layer of gravel on top.
Project	Several drains were built on the path.



óhannesar Ástudóttir

this path, the work is to create a rock bed that

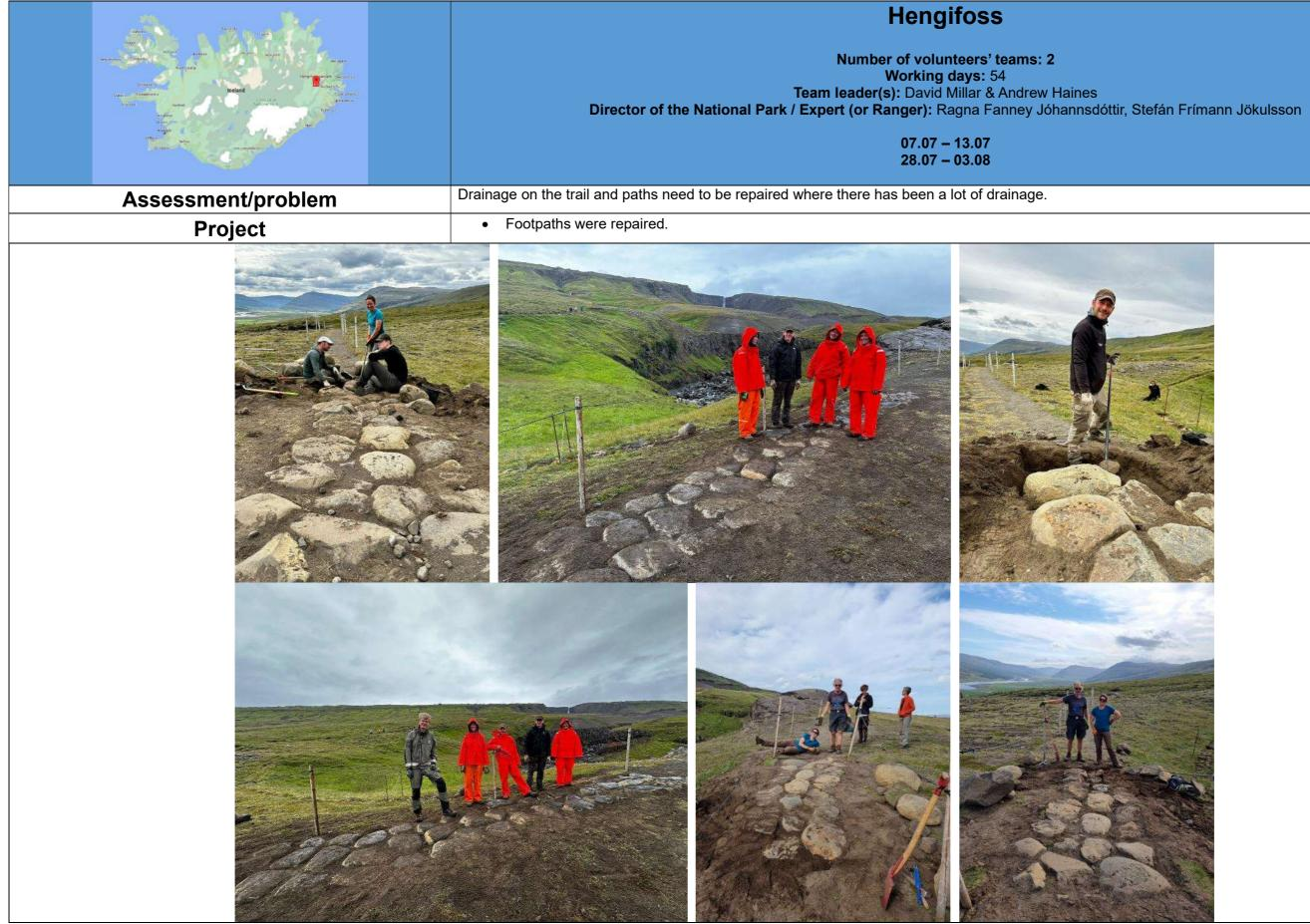


ince and the second sec	Múlagljúfur Number of volunteers' teams: 2 Working days: 54 Team leader(s): Nicky Kraft & David Millar Director of the National Park / Expert (or Ranger): Árdís Erna Halld 14.07 – 20.07 21.07 – 27.07
Assessment/problem	A very popular area that needs maintenance, drains, steps and landscaping to close off the unwanted paths
Project	<ul><li>Several drains were built from stone and timber.</li><li>Unwanted paths were closed.</li></ul>


# alldórsdóttir

## aths.





	Glymur
Annual A	Number of volunteers' teams: 1 Working days: 27 Team leader(s): Rebecca Campbell Director of the National Park / Expert (or Ranger): Arnheiður Hjörle 04.08 – 10.08
Assessment/problem	The trail up to Glymur waterfall is long and demanding and yet very popular. Maintenance of the trail is neplaces. Some unwanted paths need to be closed with ropes and poles. Markings to protect nature and enswith an emphasis on safety and nature conservation.
Project	<ul> <li>Several drains and steps were built on the path.</li> <li>Unwanted paths were closed.</li> <li>Signs put up and guiding tapes.</li> </ul>



## örleifsdóttir

# s necessary. New steps are needed in several ensure safety. The goal is to continue this work



